Just Like Starting Over (With ReADY Space)

Presented By: Eric Hougen















FOR IMMEDIATE RELEASE

Assetworks LLC Announces HBO Collaboration

ReADY Space Featured in Game of Thrones Season 8

San Antonio, TX — April 1, 2019 — Today at the Assetworks Global Headquarters,

Assetworks the appearance of ReADY Space product placement in Game of Thrones Season 8

episodes





ReADY Space Goals

- Relieve administrative burden through self service
- Crowd source space data
- Awesome space survey
- Best of class technology



Space Management 101

- Classification of Institutional Space by:
 - Room type
 - Organizational Occupant
 - Space type
 - Employee Occupant
 - Usage
 - Grants
 - Grant Employees
 - Program
- Aggregate views can inform space planning, evaluation of space efficiency, F&A rate proposals



Space Information Questions

- Where is everyone?
- Where is everything?
- Is there the right amount of the right sort of space to meet institutional goals?



Space Management Best Practices

- Space committee
- Space policies
- Current occupancy data
- Open data
- Shared responsibility for data accuracy



Municipal Property Management 101

- 000s of properties over a large geographic area
- Real Estate functions like space planning
- Emergency situations like finding City property near an active fire



What is ReADY?

- Configurable request application
- Reach 000's of people
- Low training expectation
- SSO authentication, auto provisioning
- Designed for Mobile
- Workflow and Comment Stream



Request Process Setup System Configuration L User Profile Notifications About Logout

Search Request Types

Space



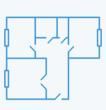




Space Planning



Search Space Data



Floor Plans



Space Survey

Facilities Services



Lighting and Power



Temperature



Clean



Appliance



Pest



Window, Blinds, Screens



Furniture Repair















F St NW

Search Property

G St NW &

Request Process Setup

System Configuration User Profile

More Filters

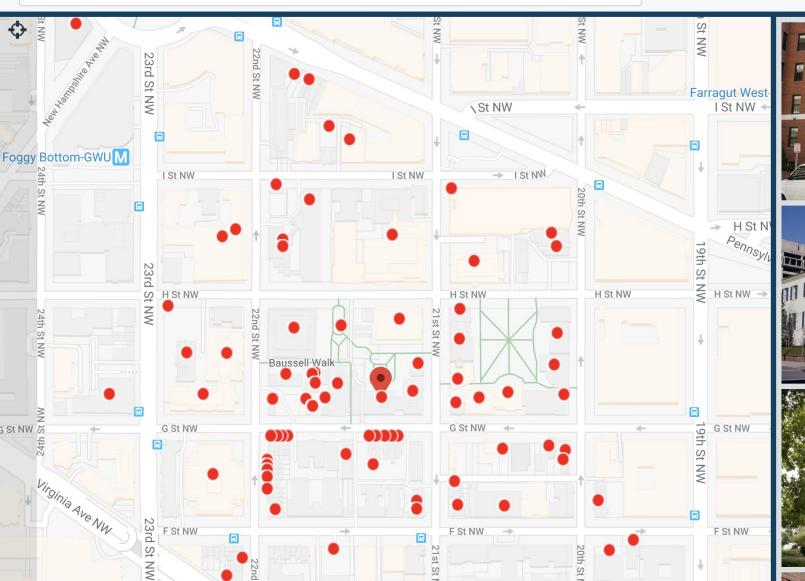
F St NW

Clear Filters

Notifications

About

Logout



F St NW

20th St NW

21st St NW





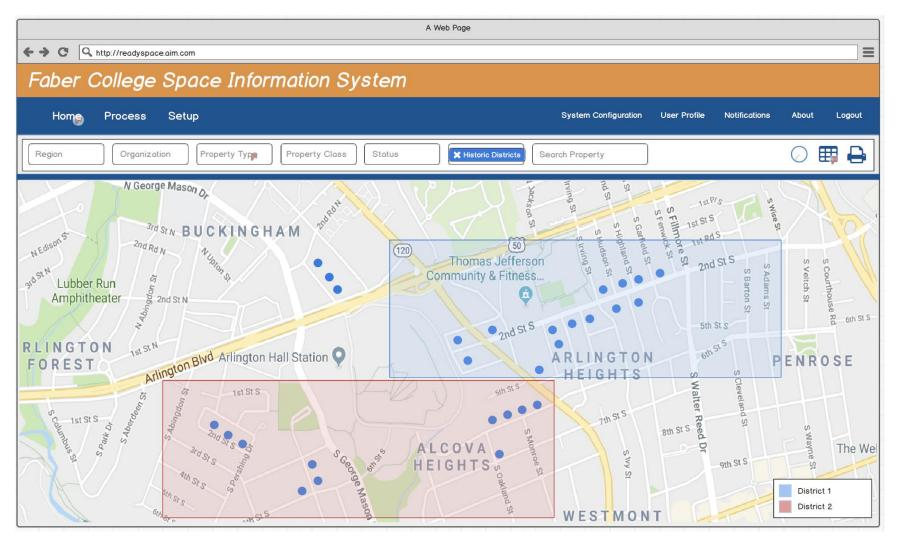






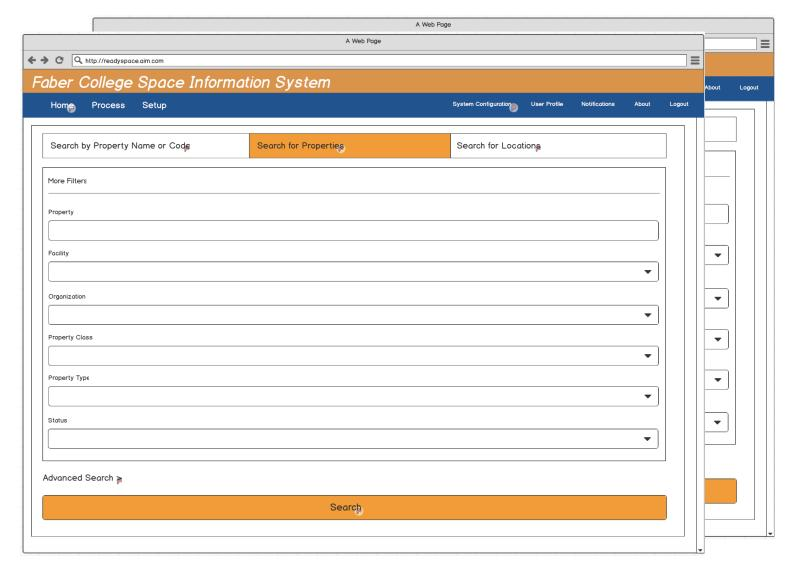


GIS data





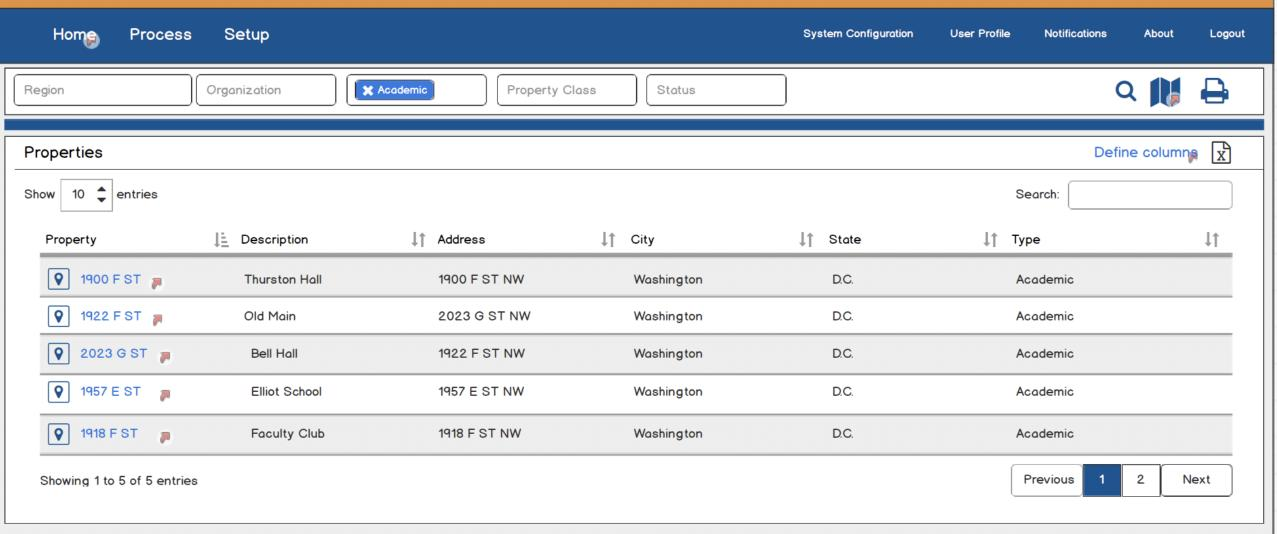
Search Space Data







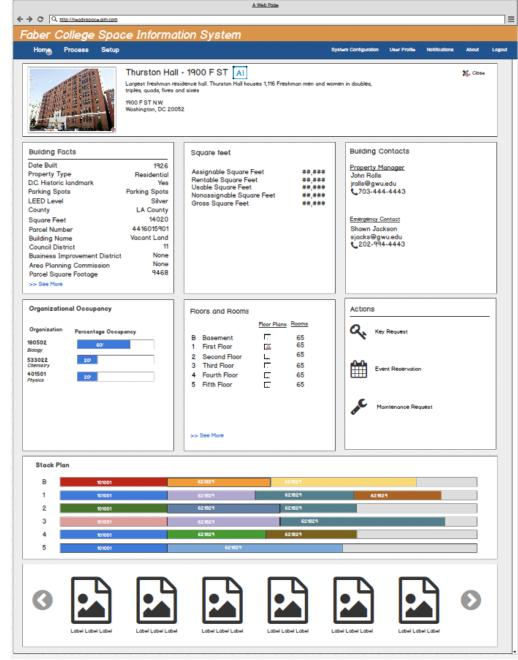
Faber College Space Information System





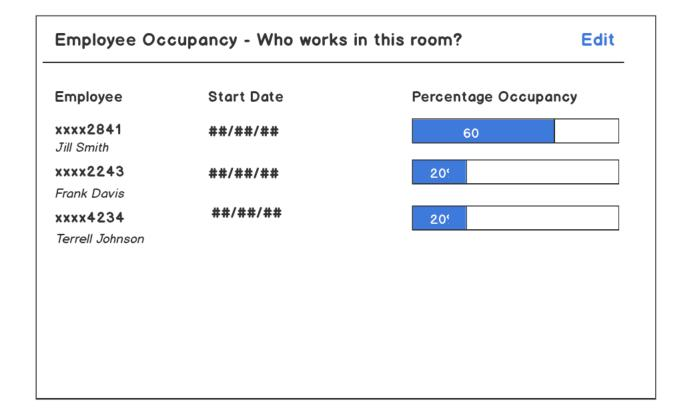
 \equiv

Property Detail





Location Detail



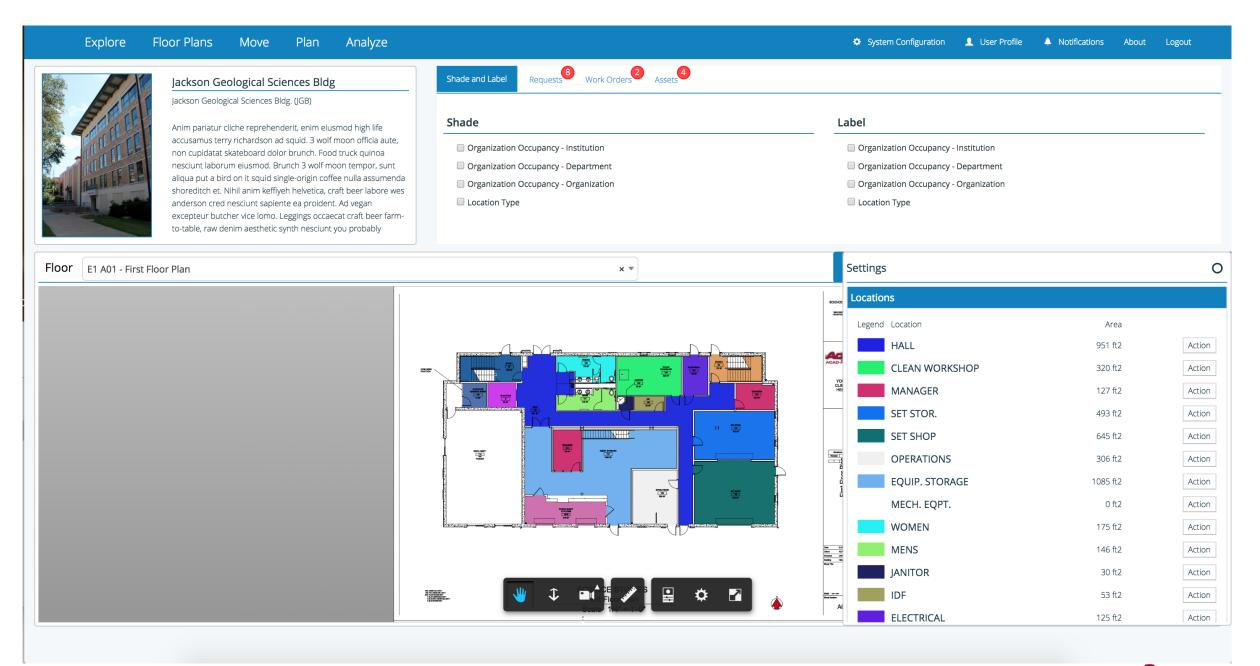




Search Floor Plans

- Autodesk Forge Viewer
 - 2D CAD and Revit files in a web browser
 - Intelligent to tie room to AiM location and space data
 - Room shading and labeling using AIM location and space data



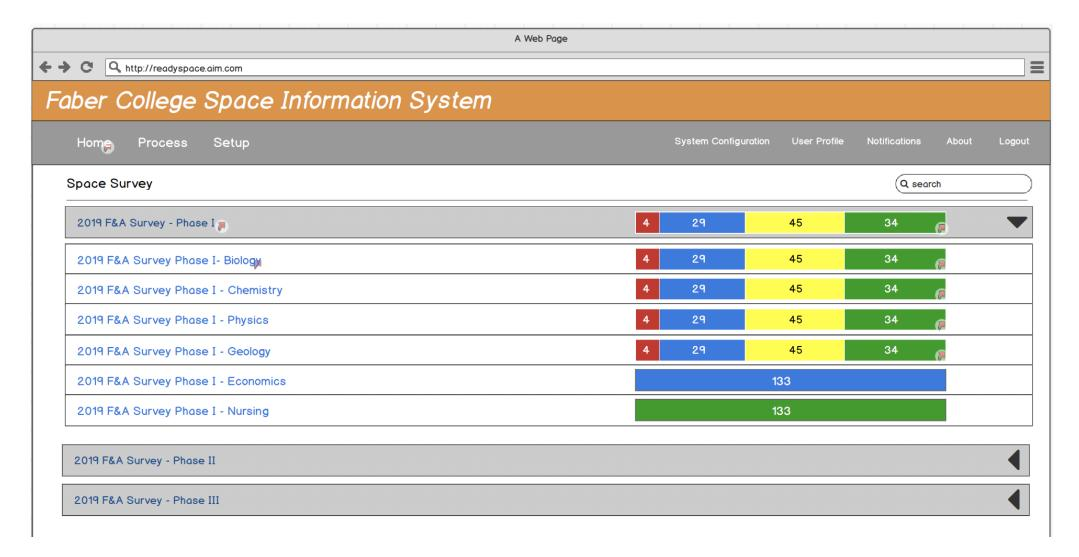


Space Survey

- Why Survey?
 - State BOG report
 - Federal Grants F&A proposal
 - Where is everyone?
 - Where is the unoccupied space?
- Management tools to monitor survey progress
- Configurable survey template to address different survey goals
- Survey generation tools to deploy lots of surveys
- Copy survey entries to multiple rooms

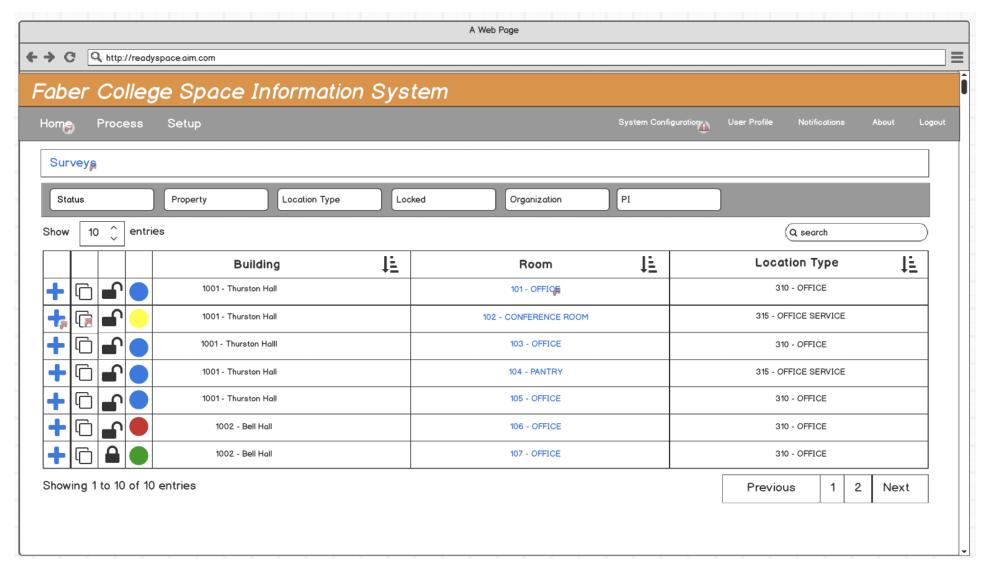


Space Survey Management View



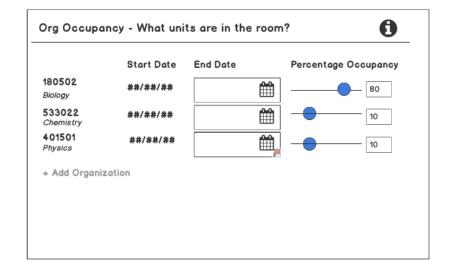


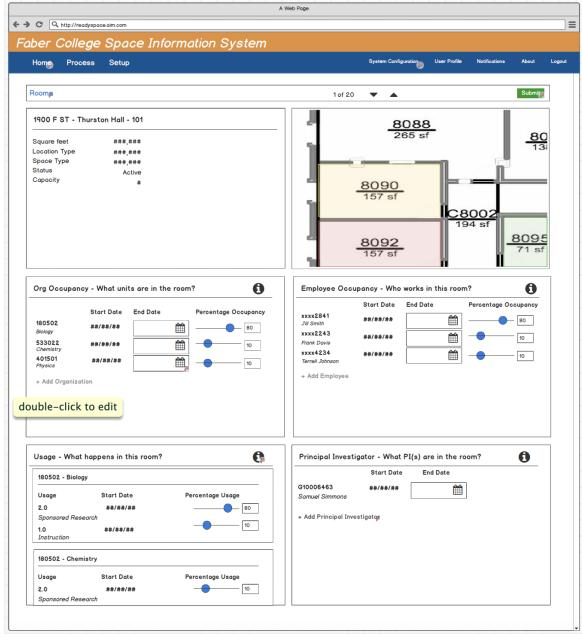
Survey Room List



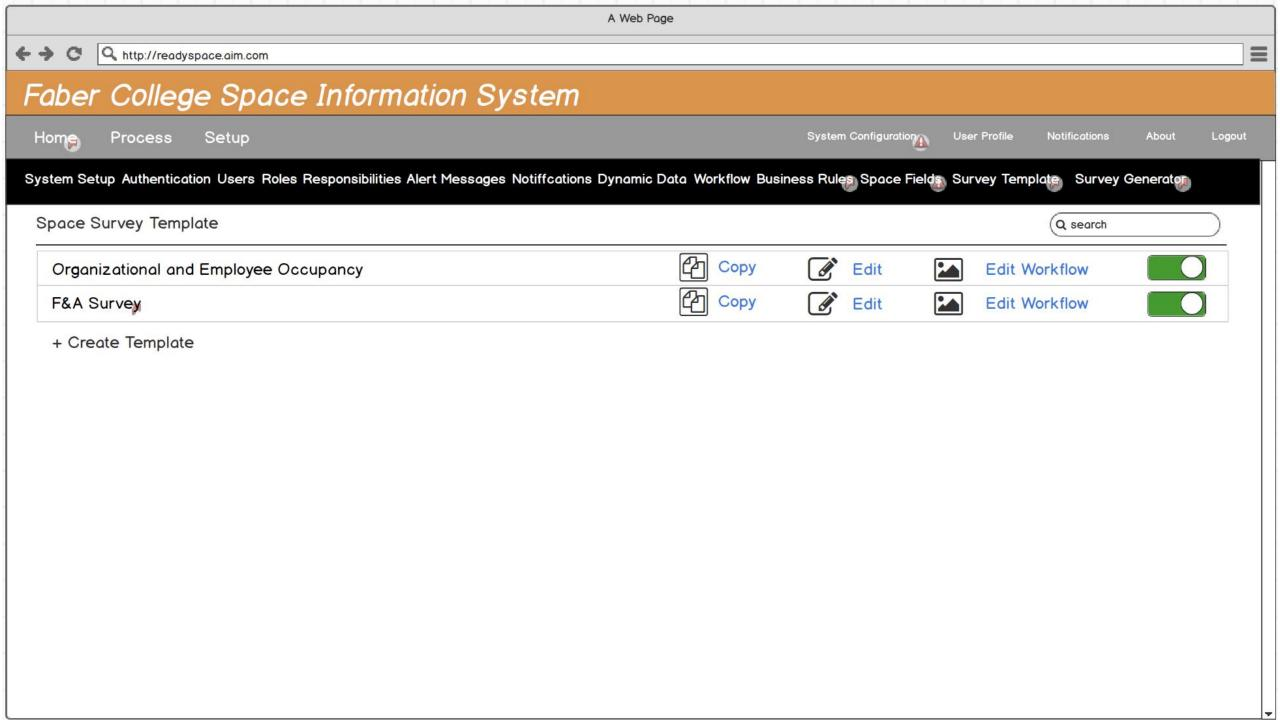


Survey Room Detail

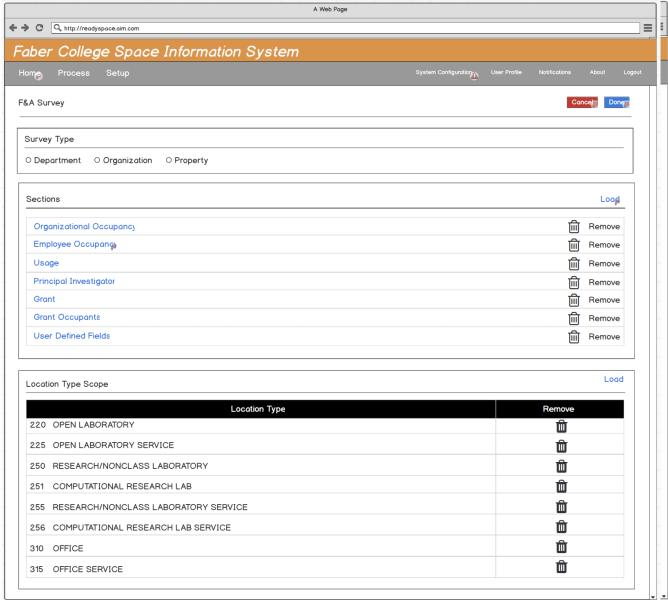






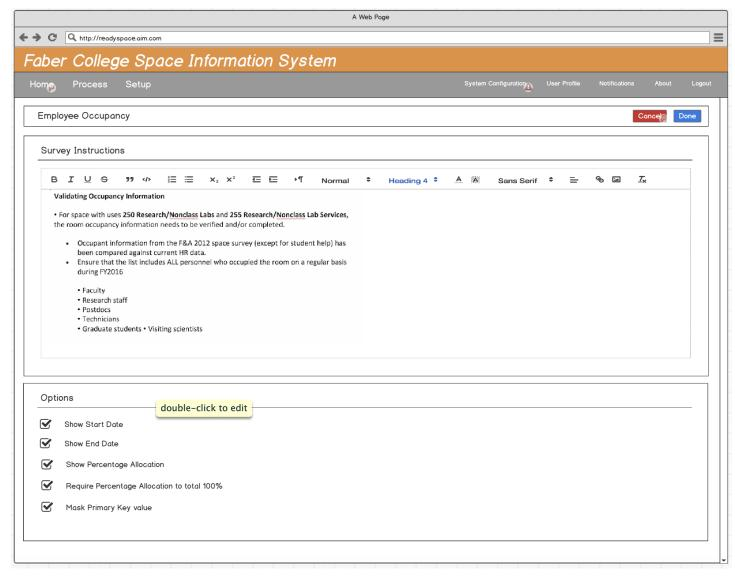


Survey Definition



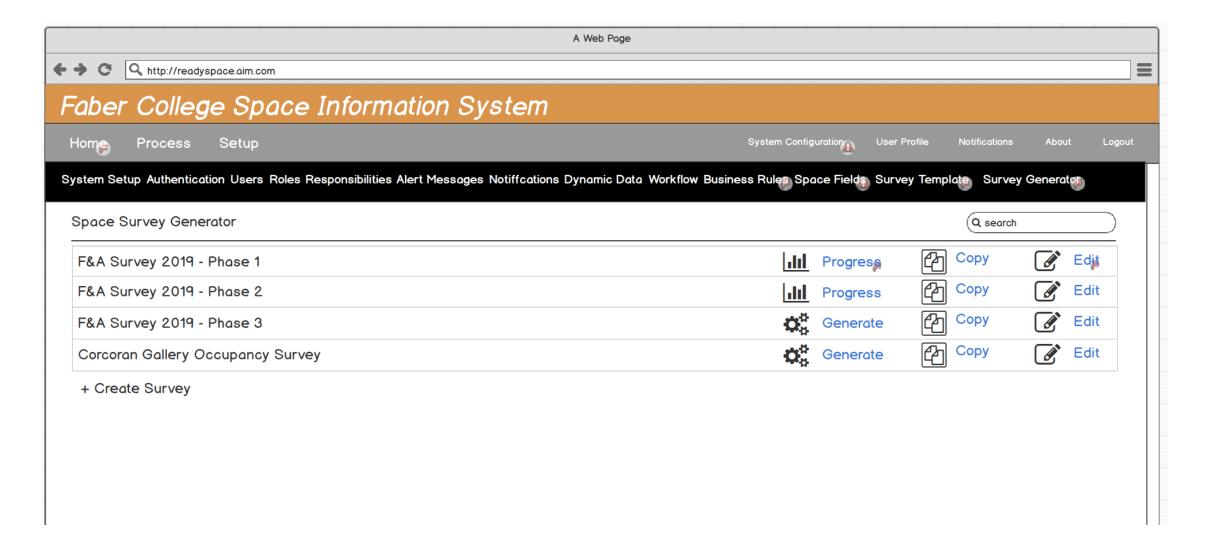


Survey Section Definition



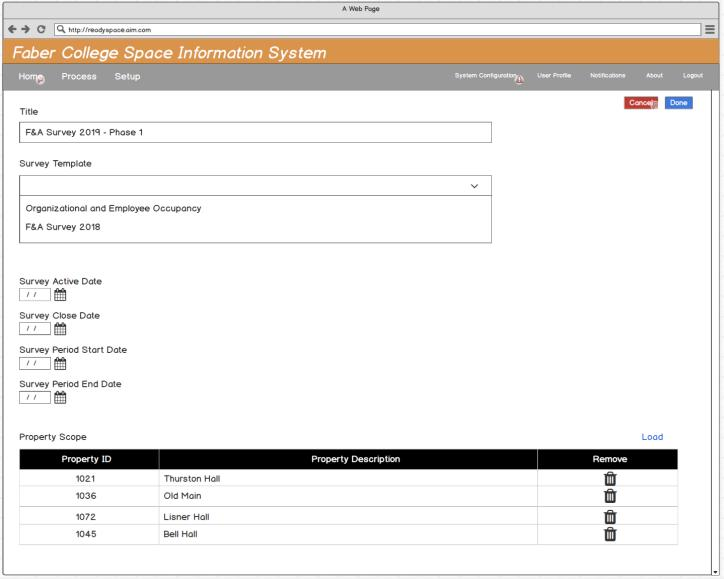


Survey Generator





Survey Generate Definition





Questions



Eric Hougen

eric.hougen@assetworks.com

703-867-2933

